Unity Mining Ltd. Update on the "Golden Granodiorite" The Dargues Project NSW

Angela Lorrigan - Sept. 15th 2015



Project fundamentals

- Located approx. 60km SE of Canberra
- Planned underground mine to produce approximately 50,000oz gold pa. over an initial 5 year mine life
- Resources: 1.6Mt at 6.3g/t for 327 koz gold
- Reserves: 1.4Mt at 5.2g/t for 233 koz gold
- Deposit remains open at depth
- Road, sediment control and box cut complete, on care & maintenance



Current status

An application to modify the existing project planning approvals — in the form of a comprehensive Environmental Assessment — was been submitted to the NSW Department of Planning & Environment.


The Environmental Assessment was accepted and lodged for Public Exhibition for a period that ended last week.







Development comparisons







Flooding in urban areas – it all goes down the drain



"Huge mounds of debris and rubbish litter North Wollongong beach"

Illawarra Mercury 3rd Sept. 2015





"Enough of the rubbish"

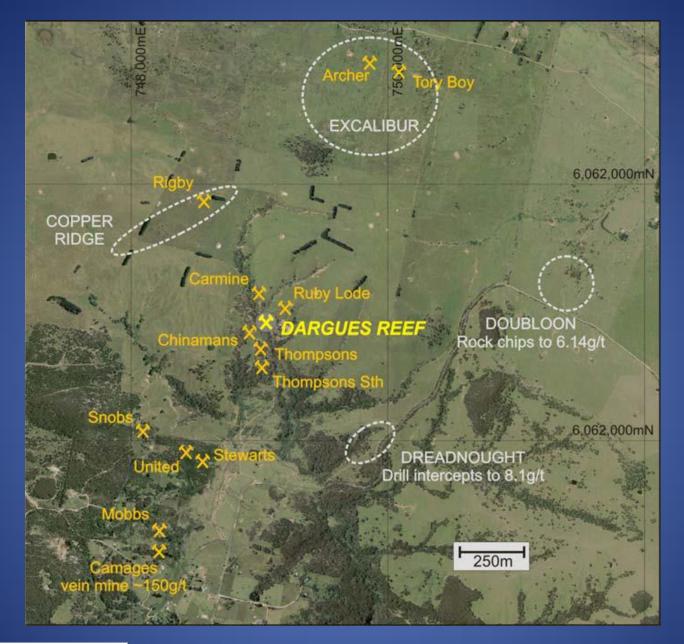


Finding the fastest way home









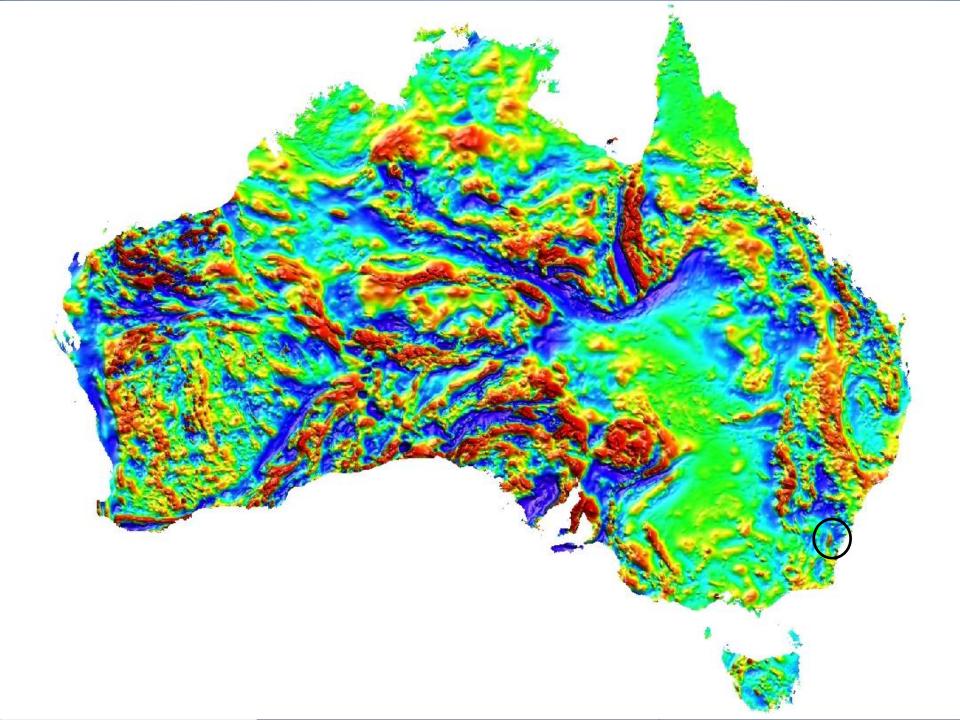


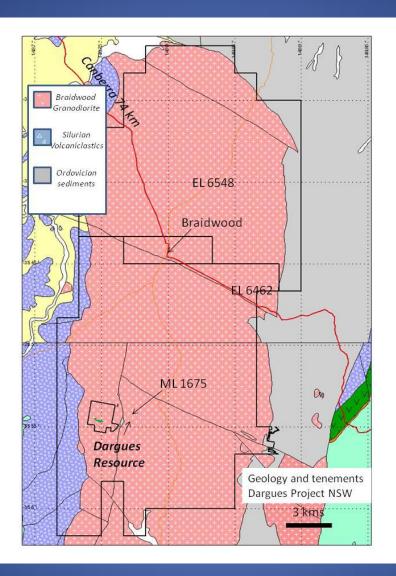
Development of an exploration strategy?

What does the mineralisation look like?


What are the main features that will help find it?











Plan view – Diorite = green; Resource = yellow; and Ruby min. = red







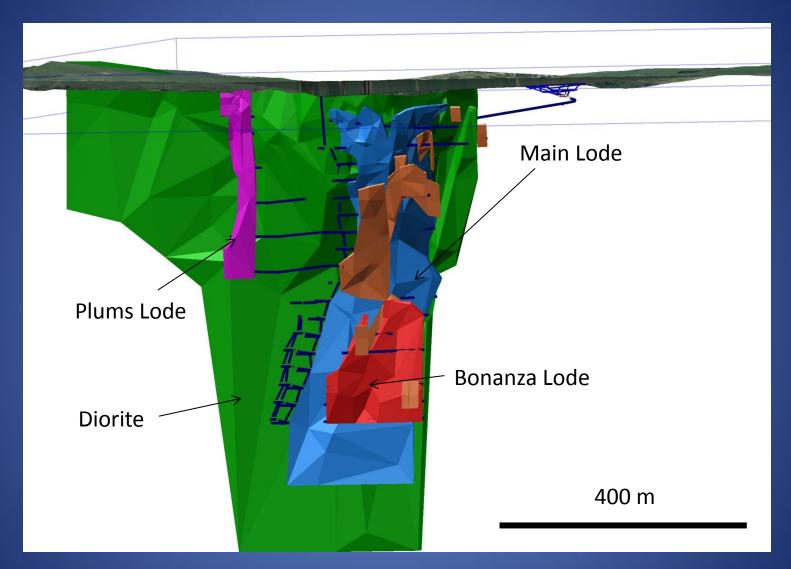




High Grade Phyllic Lode 5-20 g/t Au Ser/Chl/Carb/Py /Mag. dest.

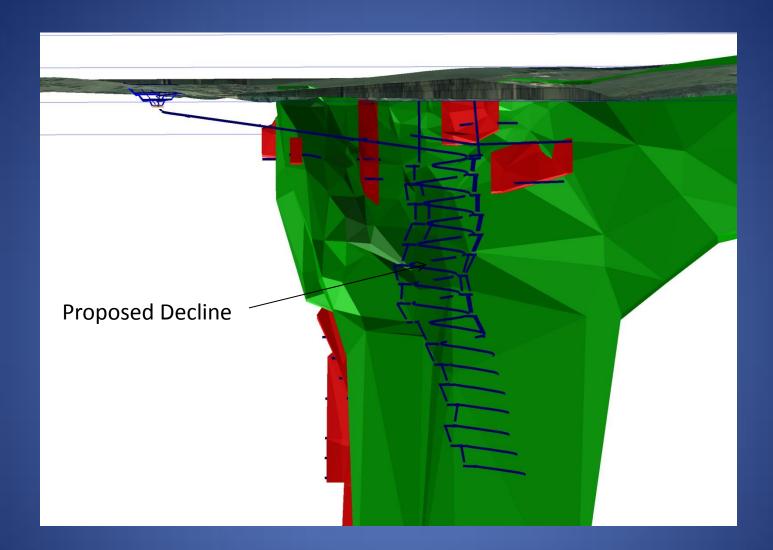
Med. Grade Felsic Lode 5-20 g/t Au Alb/Haem/Carb/Py +/- Chl/Ser Mag. dest.





Dargues Looking South

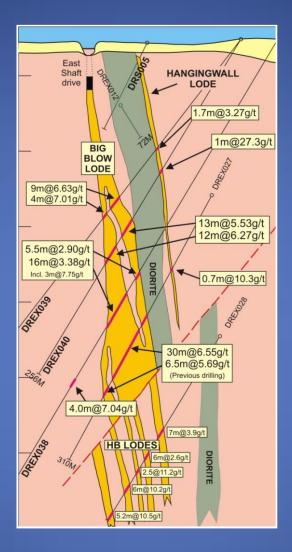




Dargues Looking North



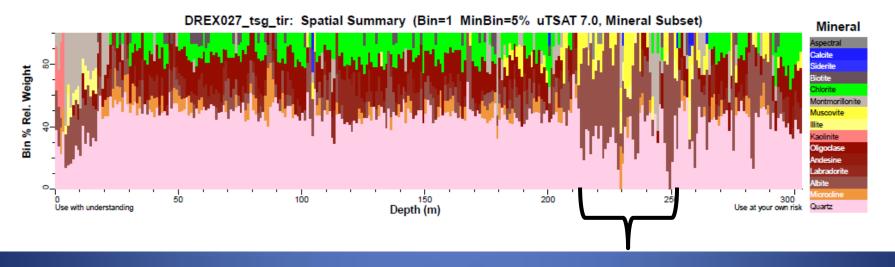
100 m



Cross section view

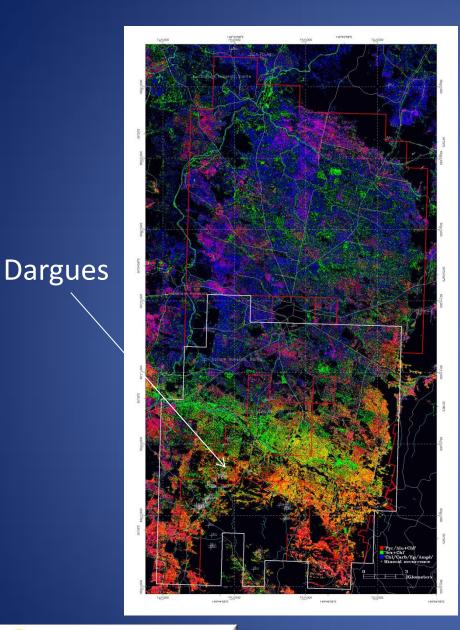


Hylogger data DREX27



Main Gold Zone



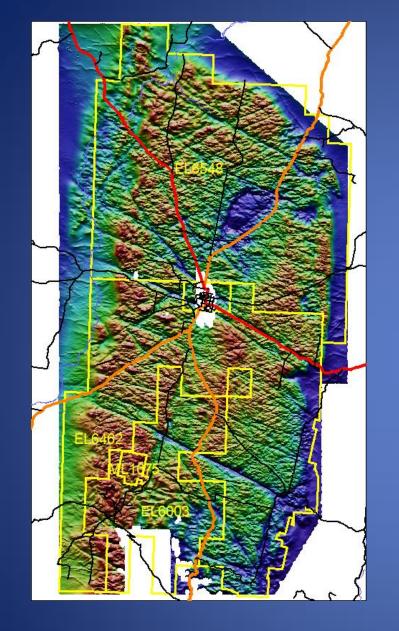



Chloritic' (chlorite/carbonate/amphibole).

Sericitic' (illite/muscovite/smectite +
chlorite/carbonate);

Pyrophyllitic' (pyrophyllite/alunite+chlorite);

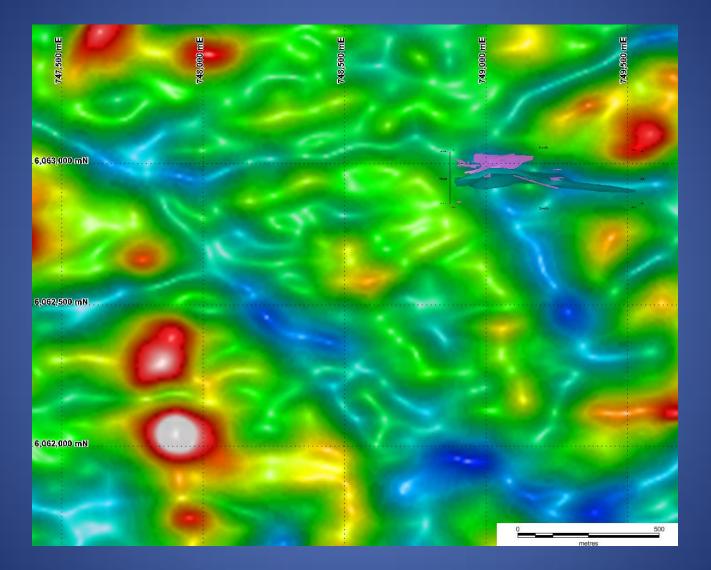






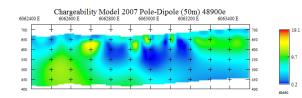


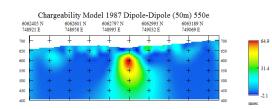
RTP Image



IP Surveys Comparison


Model of Pole-Dipole Data 2007 (25m) Vs Dipole- Dipole Data 1987 (50m)

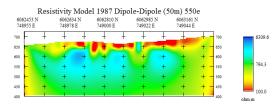




	6062450 N 749000 E		6062650 N 749000 E		6062850 N 749000 E		6063050 N 749000 E		6063250 N 749000 E		6063450 N 749000 E	
۰F	+	+	Ŧ	+	+	+	+	+_		_ ±	- 7	
• -	+	+	+	+	+	+	+	+	+	+	+ - •	
	+	+	+	+	+	+	+	+	+	+	+ - •	
ŀ	+	+	+	+	+	+	l, +	+	+	+	+ - 5	
ŀ	+	+	+	+	+	+	/ +	+	+	+	+ - 5	
ŀ	+	+	+	+	+	+	+	+	+	+	+ - 4	
H	+	+	+	+	+	+	(+	+	+	+	+ - 4	
┢	+	+	+	+	+	Ť.	<u>}</u> +	+	+	+	+ - 3	
H	+	+	+	+	+	+	1 +	+	+	+	+ - 3	
	+	+	+	+	+	+	1/1+	+	+	+	+ - 2	
∘⊢	+	+	+	+	+	1	11+	+	+	+	+ - 2	
┝┝	+	π+	+	+	+	+	+	+	+	+	+ -1	
┝┝	+	+	+	+	+	+	¹ +	+	+	+	+ -1	
\vdash	+	+	+	+	+	+	+	+	+	+	+ - 5	
L	1										o	

+






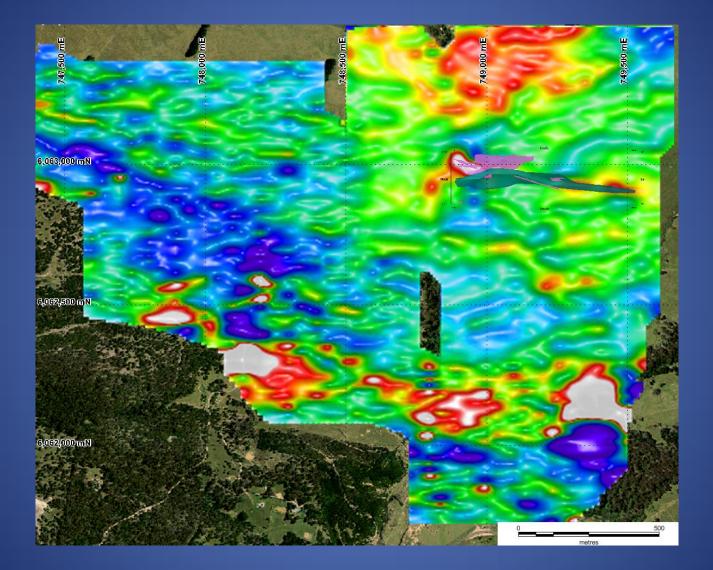
	Geology 6062450 N 749000 E		Section (gre 6062650 N 749000 E		een = 6 606285 749000	0 N	e; pink = ore t 6063050 N 749000 E		oody) 48900 6063250 N 749000 E		0e 6063450 N 749000 E	
700	- +	+	+	+	+	+	+	+	+		700	
650	- +	+	+	+	+	+ 2	+	+	+	+	+ - 650	
600	- +	+	+	+	+	+	+	+	+	+	+ - 600	
550	- +	+	+	+	+	+ 1	, +	+	+	+	+ - 550	
500	- +	+	+	+	+	+	+ /	+	+	+	+ - 500	
450	- +	+	+	+	+	1+1	+	+	+	+	+ - 450	
400	- +	+	+	+	+	1 H (+	+	+	+	+ - 400	
350	- +	+	+	+	+	÷,	+	+	+	+	+ - 350	
300	- +	+	+	+	+	+	+	+	+	+	+ - 300	
250	- +	+	+	+	+	- +	M +	+	+	+	+ - 250	
200	- +	+	+	+	+	+	<i>[</i> 1+ −]	+	+	+	+ - 200	
150	- +	+	+	+	+	+	\+ _	+	+	+	+ - 150	
100	- +	+	+	+	+	+	' +	+	+	+	+ - 100	
50	- +	+	+	+	+	-	+	+	+	+	+ - 50	
ا ہ											0	

+

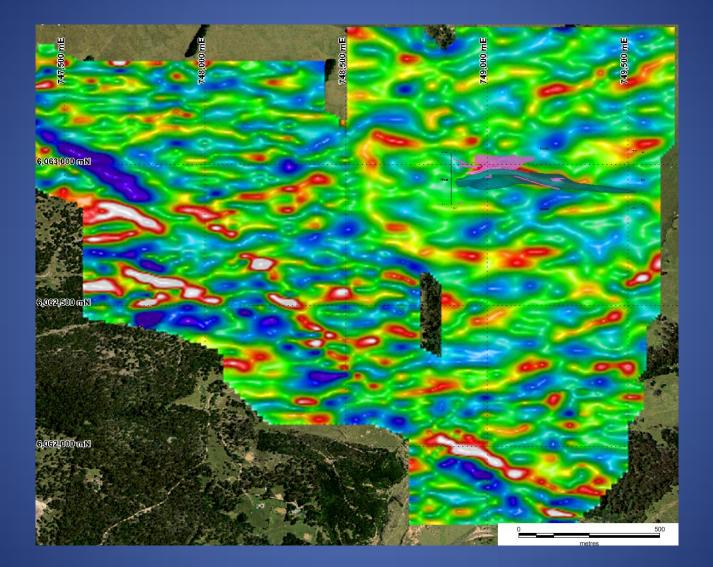
Location Plan



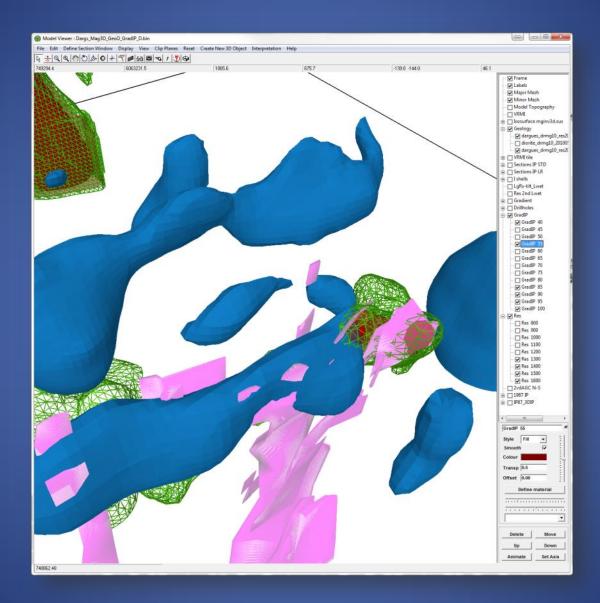
Gradient Array - Chargeability Image

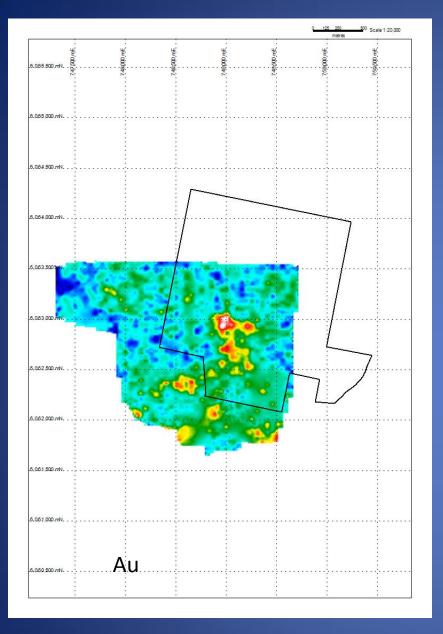


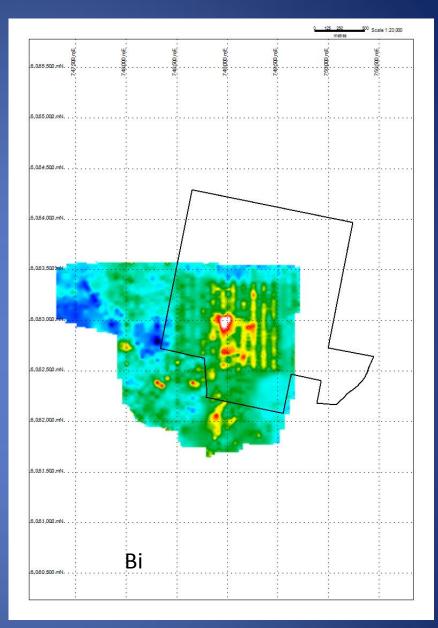
Gradient Array - Resistivity Image



3D Model snapshot













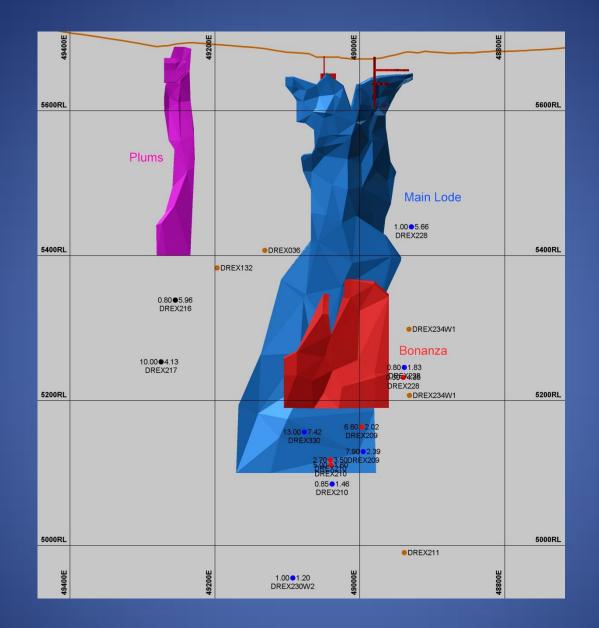
In light of this knowledge the strategy is as follows:

- 1. Prioritise the sericitic zone on the ASTER map
- 2. Identify structures with magnetic lows
- 3. Gradient array I.P with chargeability and resistivity features
- 4. Soil sampling B Horizon Au or Bi
- 5. Drill

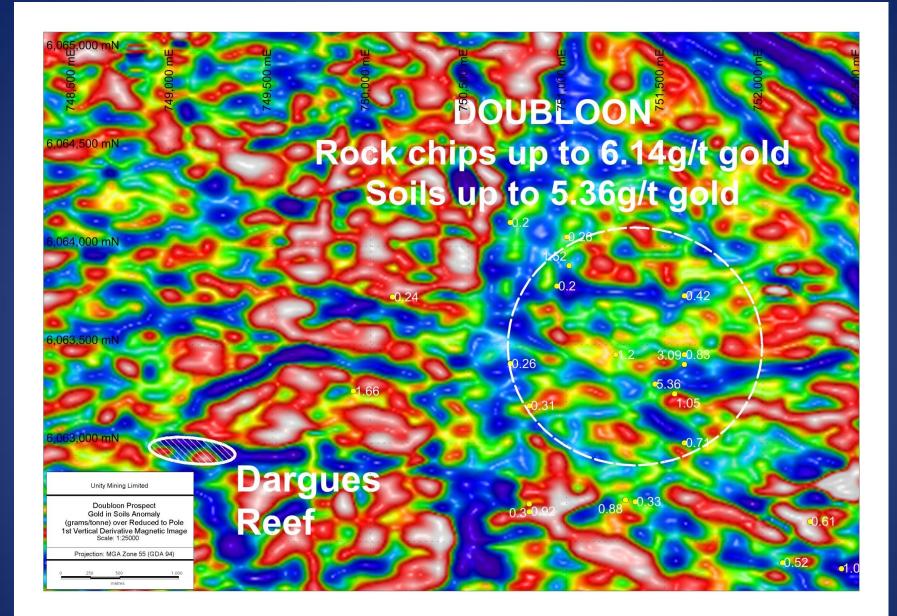
10 targets prioritised on this basis, in addition to E and W extensions of Dargues itself.

Dargues is also open at depth. The last drill hole reported 13 m @ 7.4 g/t au

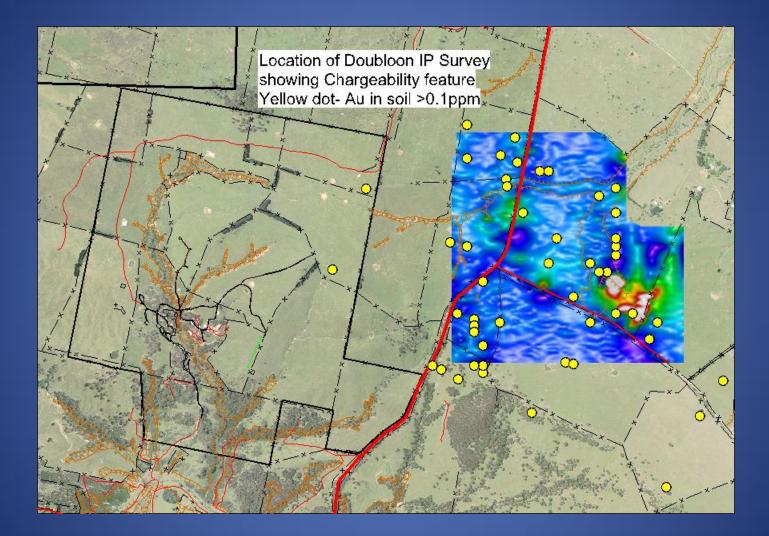




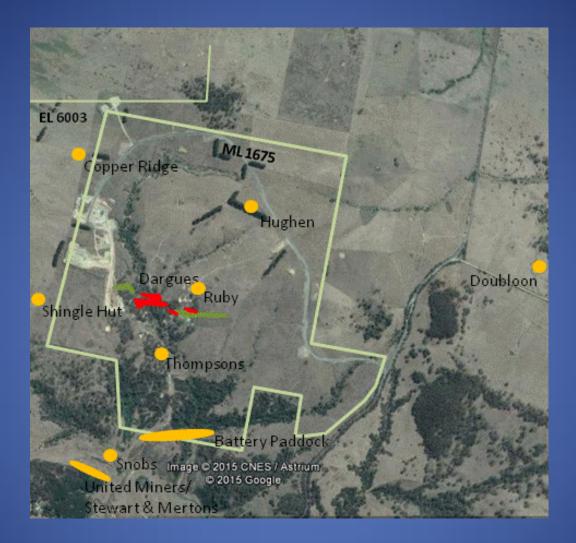
















Acknowledgements Greg Cozens Dave McInnes Drazen Vukovic

